ORIGINAL STAMPED IN RED

ORDINANCE NO.: 2022-072

Amending the Official Zoning Map to confirm the zoning for 1.229 acres 181 Newland Road, Richland County TMS# 25600-13-15(p); annexed by Ordinance No. 2022-027 enacted April 19, 2022

WHEREAS, an application has been made to amend the Official Zoning Map of the City of Columbia, S.C. to confirm the zoning for 1.229 acres 181 Newland Road, Richland County TMS# 25600-13-15(p); and,

WHEREAS, City Council adopted *Columbia Compass: Envision 2036* as the City of Columbia Comprehensive Plan by Ordinance No.: 2020-028 along with all the maps and policies contained therein, and amended from time to time, in accordance with the South Carolina Comprehensive Planning Act of 1994 (§6-29 of the SC Code); and,

WHEREAS, the City of Columbia has adopted the Unified Development Ordinance (UDO) by Ordinance No.: 2019-013 and Official Zoning Map of the City of Columbia, S.C. by Ordinance No.: 2021-001, both amended from time to time, in accordance with the authority in Title VI of the SC Code; and

WHEREAS, the City of Columbia Planning Commission has reviewed the application and made a recommendation to City Council regarding the application in accordance with §17-2.5(c)(3)(f) of the UDO; and

WHEREAS, the Columbia City Council has held a public hearing in accordance with §17-2.4(f) of the UDO and §6-29-760 of the SC Code; and

WHEREAS, the Columbia City Council has determined that the proposed rezoning meets one or more of the criteria set forth by §17-2.5(c)(4), Zoning Map Amendment Decision Standards, of the UDO; NOW THEREFORE,

- BE IT ORDAINED by the Mayor and City Council of the City of Columbia this 2nd day of August, 2022, that:
- 1. The above recitals and findings are incorporated herein by reference and made a part of this Ordinance.
- 2. The property identified as 1.229 acres 181 Newland Road and Richland County TMS# 25600-03-15(p) and as shown in Attachment A, is hereby confirmed as Light Industrial District (LI). The Official Zoning Map of the City of Columbia, S.C. is hereby amended to conform to this change.

Requested by:

Assistant City Manager Gentry


Approved by:

City Manager

Approved as to form:

City Attorney

Introduced: 7/26/2022 Final Reading: 8/2/2022





CITY COUNCIL

July 26, 2022 at 4:00pm City Hall, 3rd floor Council Chambers, 1737 Main Street, Columbia, SC 29202

ZONING MAP AMENDMENT CONFIRMATION CASE SUMMARY 1.229 acre portion of 181 Newland Road; TMS# 25600-03-15(p)

Council District:	4
Proposal:	Request to confirm the zoning of Light Industrial (LI). The property currently has interim zoning of Light Industrial (LI).
Applicant:	American Container Services, Inc.
Staff Recommendation:	Approval
Annexation PC Recommendation: First Reading: Second Reading:	03/10/2022; Approval (7-0) 04/05/2022; Approved 04/19/2022; Approved
ZMA, FLU Confirmation PC Recommendation: 1 st Reading: 2 nd Reading:	05/12/2022; Approval (4-0) 07/26/2022; Pending 08/02/2022; Pending

CURRENT PARCEL CHARACTERISTICS/CONDITIONS

Acreage: 1.229 acres Current Use: Undeveloped Proposed Use: Industrial Current Interim Land Use Classification: Neighborhood (Medium Density) Proposed Land Use Classification: Urban Edge Community Activity Center (UEAC-1) Current Interim Zoning: Light Industrial (M-1) Proposed Zoning: Light Industrial District (LI) Census Tract: 114.14

PLANS, POLICIES, AND LAND USE

Comprehensive Plan Land Use Classification

The proposed future land use classification for the subject property is Urban Edge Community Activity Center (UEAC-1) in the *Columbia Compass: Envision 2036* Future Land Use Map. The property is currently assigned an interim future land use classification of Urban Edge Community Activity Center (UEAC-1).

Urban Edge Community Activity Centers are small to medium scale, mixed-use activity centers with communityserving commercial uses and a medium to high intensity residential component, typically with a significant open space element. They provide a daily retail and service destination for a portion of the City, typically within a three-mile to five-mile radius or drive distance. These activity centers are found in the outer areas of the City, frequently near highway interchanges, and are subdivided from large, undeveloped tracts or as redevelopment of larger commercial sites. They typically are found at major intersections of major corridors and may occupy all quadrants of the intersection.

Primary Types

- Multi-family Mixed-use Small & Medium
- Business/Employment Small & Medium (excl. Flex)

Secondary Types

- Multi-family Small & Medium
- Flex Small & Medium

Tertiary Types

- Single-family Attached
- Civic/Institutional Small & Large
- Commercial Large
- Cemeteries & Mausoleums
- Parking Structures & Lots

Existing Neighborhood, Small Area, Community, and/or Corridor Plans

The subject property is not located within the study area of a neighborhood, small area, community, or corridor plan adopted by the City of Columbia or Richland County.

PROPOSED ZONING DISTRICT SUMMARY

The parcel currently has interim zoning of Light Industrial District (LI). Surrounding parcels within the City of Columbia are currently zoned Light Industrial District (LI) to the West, North, and East. Surrounding parcels in unincorporated Richland County are currently zoned M-1 to the South.

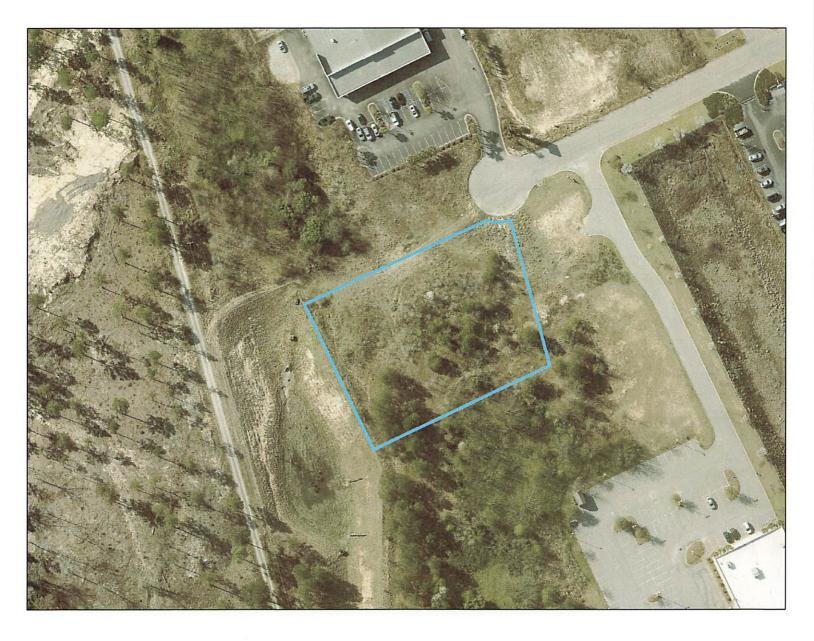
The proposed City of Columbia zoning district is Light Industrial District (LI).


Light Industrial District (LI)

The purpose of the Light Industrial (LI) District is to provide lands that allow light industrial development. Development allowed in the LI District includes wholesaling, distribution, storage, processing, research and development, light manufacturing, and related development. The district also accommodates support uses such as office and limited commercial uses that primarily serve the principal industrial uses.

STAFF RECOMMENDATION

Staff recommends the confirmation of the zoning of Light Industrial District (LI) on the property.





1.229 acre portion of 181 Newland Road, TMS# 25600-03-15(p); Current Interim Zoning: LI, Proposed Zoning: LI



Department of Planning & Development Services

ORIGINAL PREPARATION/DATE: This map was prepared by: Shane Shaughnessy Date: 5/13/2022



0 60 120 240



** DATA SOURCE - CITY OF COLUMBLA, GIS DIVISION

Proposed Zoning District

(c) LI: Light Industrial District

(1) Purpose

The purpose of the Light Industrial (LI) District is to provide lands that allow light industrial development. Development allowed in the LI District includes wholesaling, distribution, storage, processing, research and development, light manufacturing, and related development. The district also accommodates support uses such as office and limited commercial uses that primarily serve the principal industrial uses.



(2) Use Standards

Allowed uses and use-specific standards for principal, accessory, and temporary uses are established in Article 4: Use Regulations.

Standard	All Uses	
Lot Area, min. (sf.)	N/A	
Lot Width, min. (ft.)	N/A	
Lot Coverage, max. (% of site area)	N/A	
Density, max. (du/acre)	N/A	
1 Front Yard Setback, min. (ft.)	25	
Side Yard Setback, min. (ft.)	N/A	
Rear Yard Setback, min. (ft.)	N/A	
2 Building Height, max. (ft.)	75	



	(4) Reference to Other Star	ndards		
Sec. 17-5.1	Access, Mobility, and Circulation	Sec. 17-5.8	Fences and Walls	
Sec. 17-5.2	Off-Street Parking, Bicycle Parking	0	Exterior Lighting	
Sec. 17-5.3	Landscaping	0	Signs	
Sec. 17-5.4	Tree Protection	Sec. 17-5.11	Green Building Standards	
Sec. 17-5.5	Open Space	Sec. 17-6.2	Minimum Design Standards	
Sec. 17-5.6	Neighborhood Compatibility	0	Improvements and Sureties	
Sec. 17-5.7	Form and Design Standards	Article 9	Definitions and Rules of Measurement	

